SUBJECT: A RESOLUTION OF THE MATANUSKA-SUSITNA BOROUGH ASSEMBLY AUTHORIZING THE BOROUGH MANAGER TO SELL THE KASHWITNA EAST SALVAGE TIMBER HARVEST (MSB008103).

AGENDA OF: April 2, 2024

ASSEMBLY	ACTION:	Approved	under	the	consent	agenda	04/02/24	-	ВЈН

AGENDA ACTION REQUESTED: Present to Assembly for consideration.

Route To	Signatures				
Originator	X Joe Metzger 5 igned by: Joe Metzger	3 / 2 0 / 2 0 2 4			
Department Director	X George W Hays	3 / 2 0 / 2 0 2 4			
Finance Director	X Cheyenne Heindel	3 / 2 1 / 2 0 2 4			
Borough Attorney	X John Aschenbrenner	3 / 2 1 / 2 0 2 4			
Borough Manager	X Michael Brown	3 / 2 1 / 2 0 2 4			
Borough Clerk	X Lonnie McKechnie	3 / 2 2 / 2 0 2 4			

ATTACHMENT(S): Fiscal Note (1pp)

Kashwitna East Salvage Timber Harvest Map (1 pp) Resolution Serial No. 24-034 (1 pp)

SUMMARY STATEMENT: The Matanuska-Susitna Borough Land and Resource Management Division is proposing a salvage timber sale on approximately 145 acres of Borough-owned forestland on Borough parcels Tax ID 20N04W07A001 and 20N04W08A001. The parcels encompass approximately 657 acres, but only 145 acres are included in the proposed harvest area. This salvage harvest is a land conversion from forestland to a material site. A Borough Conditional Use Permit for material extraction was approved by the Planning Commission September 19, 2022. The timber harvest will help prepare the site.

Page 1 of 2 IM No. 24-067

There are an estimated 760 cords of timber consisting of a mix of birch, spruce, and aspen.

Pursuant to MSB 23.05.025, the public comment period was open from February 12 through March 14, 2024. No public comments were received.

This salvage sale is proposed to be offered over-the-counter on a first come first served basis, similar to the majority of previous timber sales.

A salvage harvest within the subject Borough parcel is being proposed to prepare the area for future material extraction.

These parcels are immediately south of the QAP material site located east of milepost 78 of the Parks Highway.

The proposal for the timber salvage sale was made to realize the maximum public benefit of the forestland before it is converted to a different land use.

RECOMMENDATION OF ADMINISTRATION:

Matanuska-Susitna Borough Assembly adoption of Resolution Serial No. 24-034 authorizing the Borough Manager to sell the Kashwitna East Salvage Timber Sale over-the-counter(MSB008103).

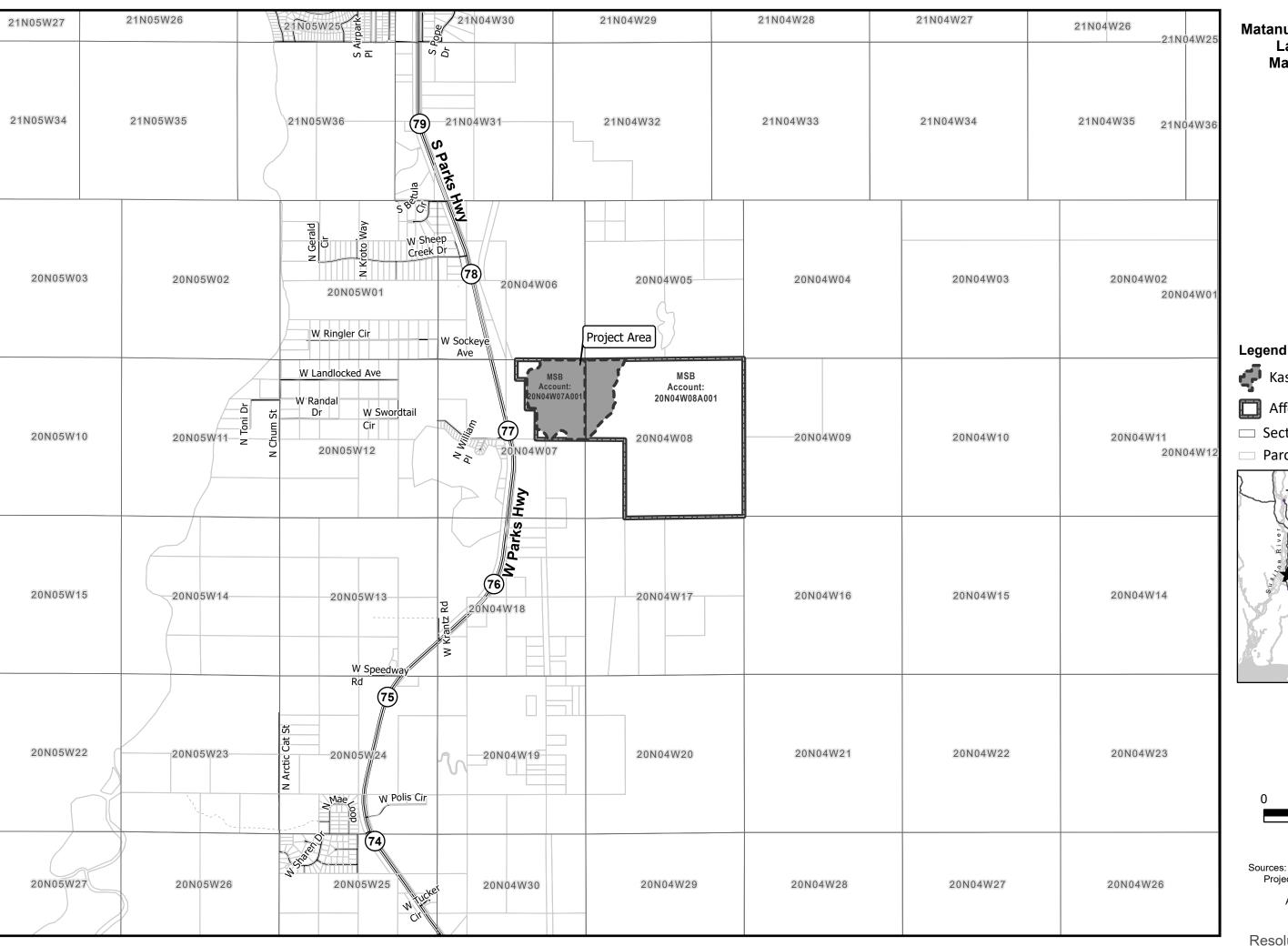
Page 2 of 2 IM No. 24-067

MATANUSKA-SUSITNA BOROUGH FISCAL NOTE

Agenda Date: April 2, 2024

SUBJECT: A RESOLUTION OF THE MATANUSKA-SUSITNA BOROUGH ASSEMBLY AUTHORIZING THE BOROUGH MANAGER TO SELL THE KASHWITNA EAST SALVAGE TIMBER HARVEST (MSB008103).

FISCAL ACTION (TO BE O	FISCAL IMP	FISCAL IMPACT YES NO						
AMOUNT REQUESTED *	FUNDING SO	OURCE Timber	Sale					
FROM ACCOUNT#	PROJECT							
TO ACCOUNT: 203.000.000 3xx.xxx			PROJECT#					
VERIFIED BY:								
3/20/2024 X Liesel Weiland								
Signed by: Liese I W								
EXPENDITURES/REVENUES: (Thousands of Dollars)								
OPERATING	FY2024	FY2025	FY2026	FY2027	FY2028	FY2029		
Personnel Services								
Travel								
Contractual								
Supplies								
Equipment								
Land/Structures								
Grants, Claims								
Miscellaneous								
TOTAL OPERATING								
CAPITAL								
REVENUE	*					T		
UNDING:		(T	housands of Dollars)			-		
General Fund								
State/Federal Funds								
Other	*							
TOTAL	*							
OSITIONS:						1		
Full-Time								
Part-Time Temporary								
NALYSIS: (Attach a separate p	age if necessary) * A	Amount depends on actu	al sale price of timb	er		1		
APPROVED BY:			3 / 2 1 / 2 0 2 4					
X Cheyenne Heindel								



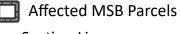
Matanuska - Susitna Borough Land and Resource **Management Division**



Kashwitna East Timber Salvage

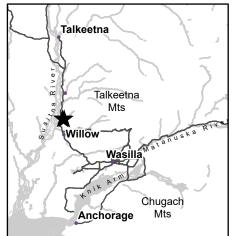
> **Vicinity** Мар

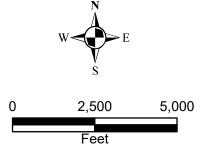
Kashwitna East Project Area



 ☐ Section Lines

Parcels





Date: February 2024 Sources: MSB GIS, MSB LRMD, AK DOT Projection: NAD 83 AK ST PLN Z4 Location: MSB Author: MSB LRMD/GIS

IM No. 24-067 Resolution Serial No. 24-034