SUBJECT: AN ORDINANCE OF THE MATANUSKA-SUSITNA BOROUGH ASSEMBLY APPROVING LAND CLASSIFICATION OF A BOROUGH-OWNED PROPERTY AS RESERVED USE LAND FOR THE PURPOSE OF AN EMERGENCY SERVICES FACILITY IN THE CORE AREA. (MSB008189)

AGENDA OF: May 20, 2025

ASSEMBLY ACTION: Adopted without objection 06/03/25 - BJH

AGENDA ACTION REQUESTED: Introduce and set for public hearing.

Route To	Signatures
Originator	X Lisa Gray Signed by: Lisa Gray
Land & Resource Management Manager	X e coverable Signature X Joe Metzger Signed by: Joe Metzger
Community Development Director	4/30/2025 X Jillian Morrissey Signed by: Jillian Morrissey
Emergency Services Director	X Ken Barkley
Finance Director	Signed by: Kenneth Barkley Recoverable Signatore X Cheyenne Heindel Signed by: Cheyenne Heindel
Borough Attorney	S/S/2025 X Nicholas Spiropoulos Signed by: Nicholas Spiropoulos
Borough Manager	S/S/2025 Michael Brown Signed by: Mike Brown
Borough Clerk	Kecoversble Signsture X Lonnie McKechnie Signed by: Lonnie McKechnie

ATTACHMENT(S): Map (1 pp)

Best Interest Finding (3 pp) Public Comment (1 pp) Planning Commission Resolution No. 25-05 (2 pp) Central Mat-Su FSA Board of Supervisors (5 pp) Site Investigation (6 pp) Ordinance Serial No. 25-065 (2 pp)

SUMMARY STATEMENT:

The Land and Resource Management Division proposes land classification for a twelve and one half (12.5) acre portion of a sixty-acre Borough-owned property for the purpose of reserving land for a future fire station. The Department of Emergency Services (DES) plans to combine and relocate the Maynard Public Safety Building, Station 5-2 and Cottonwood Public Safety Building, Station 6-5, into one new location. The new station will provide fire and ambulance services. The property is located south of Bogard Road and Tait Drive intersection. The identified property is the E1/2 SW1/4 of Section 31, Township 18 North, Range 1 East, Seward Meridian, lying south of the northerly right-of-way limit of Bogard Road, described as Parcel 3, Matanuska-Susitna Borough Resolution No.2004-002-PWm (tax Waiver account number 18N01E31C013). In January 2025 the Assembly classified a five-acre portion in the north-east corner of the parcel for the future fire station. At the time of the classification staff did not have a facility design. Public Works has started working on the facility design and determined the north-west corner would be a better location.

MSB Public Works Department, Pre-Design & Engineering Division provided a site investigation report. The report recommended the northern half of the property for development as a public safety building site with access onto Borgard Road or to an extension of Tait Drive.

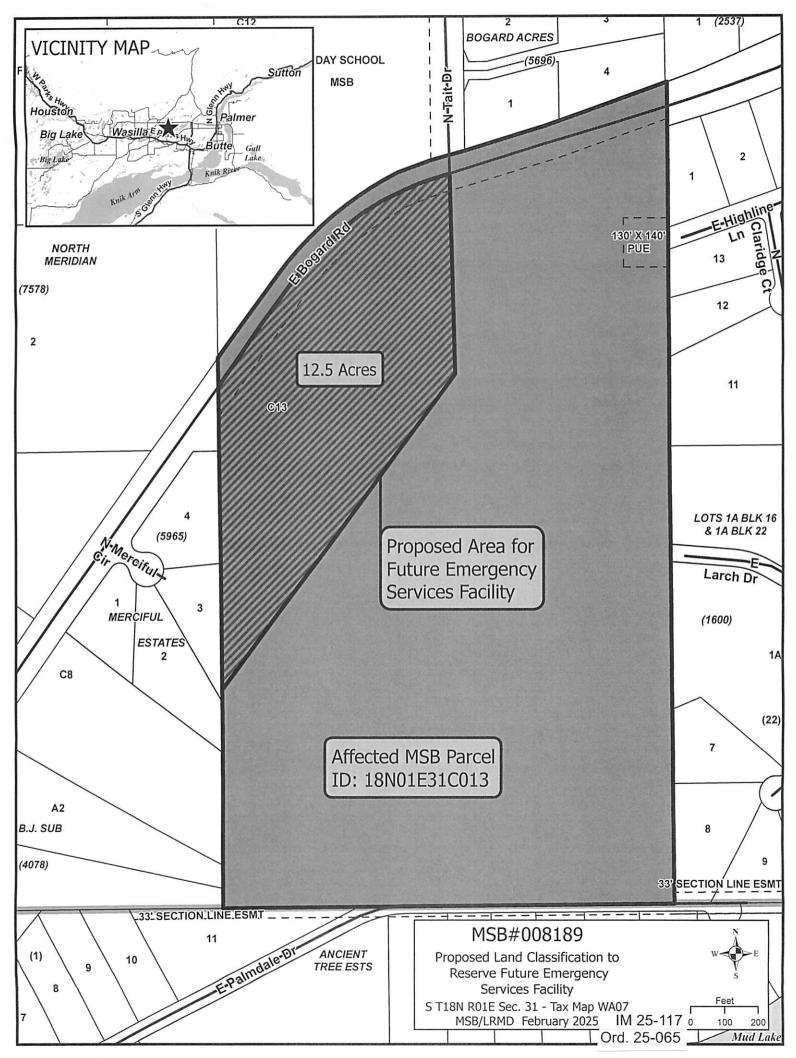
An inter-department review was conducted, and public notice was completed in accordance with MSB 23.05.025. There were no comments or objections from the inter-department review. One public comment was received which was in support of the new DES facility.

The Central Mat-Su Fire Service Area Board of Supervisors approved a motion supporting Chief Keenan to work with Land Management and DES on moving forward with allocating the land on Bogard to build the new fire station 5-2/6-5.

The Planning Commission adopted Resolution Serial No. 25-05 on April 21, 2025, recommending Assembly approval of land classification.

RECOMMENDATION OF ADMINISTRATION:

Matanuska-Susitna Borough Assembly approval of the land classification as set forth in the attached Best Interest Finding and Ordinance Serial No. 25-065.



and the second se

BEST INTEREST FINDING For the Classification of Borough-owned Land

I. Summary of Proposed Action

The Matanuska-Susitna Borough, Emergency Services has identified a Borough-owned parcel for a future fire station in the core area. Emergency Services plans to combine and relocate Public Safety Building 5-2 and Public Safety Building 6-5 (only fire division) into one new location. The identified property is located at the intersection of N. Tait Drive and E. Bogard Road. The proposal is to classify twelve and half (12.5) acres in the north-west corner of the property as RESERVED USE LANDS-ESF (Emergency Services Facility). In January 2025 the Borough Assembly classified a five-acre portion of said property in the north-<u>east</u> corner of the parcel for the future fire station. At the time of the classification staff did not have a facility design. Public Works has started working on the facility design and determined the north-west corner of the property would be a better location. The property has some topographic constraints and the location in the north-west corner will provide more area for the proposed facility with less topographic issues. See attached map.

II. Property Site Factors

- A. Location: The subject property is located on E. Bogard Road across the street from the Mat-Su day School. There are several ways to access the property and those are from E. Bogard Road, E. Highline Lane, E. Larch Drive, and E. Palmdale Drive. This property is outside the city limits.
- **B.** Legal Description: The property is located within the E1/2 SW1/4 of Section 31, Township 18 North, Range 1 East, lying south of the northerly right-of-way limit of Bogard Road, Seward Meridian, Palmer Recording District, Third Judicial District, State of Alaska, approximately 60 acres. The tax account number is 18N01E31C013. The portion to be classified is the twelve and half (12.5) acres in north-west corner of said property.
- C. Land Status: The subject property was acquired from the State of Alaska by patent. Patent No. 16172, Book 927, Page 730, dated December 24, 1991, in the Palmer Recording District.

D. Restrictions:

1. Land Classification

The five acres in the north-east corner is classified as Reserved Use for a future fire station. The remainder of the property is not classified.

2. Land Use Plans

Core Area Comprehensive Plan. The plan encourages public lands be managed to support the community land needs.

MSB008189,	Best	Interest	Finding	Page	1 of 3	IM No.	25-117
					Ordinance	Serial No.	25-065

- 3. <u>Title Restrictions</u> None
- 4. <u>Covenants</u> None
- 5. <u>Zoning</u> None
- 6. <u>Easements & Other Reservations</u> Property is subject to the following rights-ofway: Easement recorded November 25, 1980, in Book 223 at Page 597, Right-of-Way Transmission line as reserved on Patent No. 16172 recorded December 24, 1997, in Book 927 at Page 730, Notice of Public Dedication recorded April 7, 2015, at serial number 2015-006564-0, ADL 226779, and a 50-foot section line easement along section line.
- E. Current Land Use: There are no known current uses.
- **F.** Surrounding Land Use: School, School District Maintenance building, commercial and Residential.
- **G. Existing Infrastructure:** On the north side of the property and partially across the property runs three-phase Matanuska Electric Association powerlines. Matanuska Telephone Association has buried copper communication lines in the existing right-of-way, on the north side of Bogard. Natural gas is available in the general area to the north of the property.
- H. Soils & Terrain: The topography is moderately steep in the north half of the property generally sloping downward from northwest to southeast starting at an elevation of 430 feet down to 344 feet (NAVD 88 datum) in the middle of the property at a grade of roughly 9%. The southern half of the property has steeper slopes, and moraine features and contains a 5-acre depression with a wetland that drains to the southwest. Other than the depressed area, the site is well drained and outside any flood zones. Soils on the property are classified by the Natural Resources Conservation Service as Knik silt loam, which consists mostly of course gravels and sands overlain by a layer of silt and organics that is typically 2 feet thick. Vegetation consisted primarily of birch with some spruce and cottonwood trees.
- I. Resources: None
- J. Assessment: The 2025 assessed values of the entire property is \$894,700.
- III. Public, Board and Commission Comments & Recommendations

In accordance with Title 23 and the Land Management Policy and Procedure Manual, landowners within 600 feet of the proposed property have been notified of the proposed land classification. Additionally, notices were published in the Frontiersman and posted in the

MSB008189, Best Interest Finding Page 2 of 3 IM No. 25-117 Ordinance Serial No. 25-065 Wasilla Post Office and on the Borough website. The North Lakes Community Council, the local Road Service Area and Fire Service Area boards were also asked to comment.

Central Mat-Su Fire Service Area Board of Supervisors (BOS) reviewed the proposed site and unanimously passed a motion to move forward with allocating the land on Bogard and Tait to build the new fire station 5-2/6-5. BOS meeting minutes are attached.

Inter-Department and Public Comments:

No objection was received from the Borough inter-department review. The Borough Public Works Department conducted a site investigation and recommended the northern half of the property for development as a public safety building site with access onto Bogard Road. The site investigation report is attached. There has been one (1) public comment received as a result of the public noticing. The commenter fully supports the classification, see attached comment.

On April 21, 2025, the Planning Commission unanimously approved Resolution No. 25-05 recommending the Assembly approve an ordinance classifying a portion of tax parcel 18N01E31C013, as "Reserved Use Lands (ESF)" for purpose of future emergency services facility.

IV. Analysis & Discussion

Classification of Borough lands for reserved use is consistent with the Borough's policy to create an asset management plan. The classification of this parcel as Reserved Use Lands -ESF (Emergency Services Facility) is consistent with the Borough's goal to provide future public safety facilities throughout the Borough.

The classification for the parcel is a portion of the parent parcel. Surveying and subdividing the parcel by a plat or waiver subdivision prior to development may be desirable but is not required while the Borough owns the parent parcel.

V. Administrative Recommendation

The Community Development Department, Land & Resource Management Division respectfully recommends classification of a twelve and half (12.5) acre portion of said parcel as Reserved Use Land – ESF as shown on the attached vicinity map.

MSB 23.05.100(A)(13) defines "Reserved Use Lands" are those lands which have been transferred, assigned, or designated for present or future public use, or for use by a government or quasi-government agency, or for future development of new town sites, or for future expansion of existing public uses.

Authority: Classify land MSB 23.05.005, 23.05.100

Lisa Gray

From: Sent: To: Subject: Land Management Monday, March 17, 2025 1:49 PM Lisa Gray FW: MSB008189 Land Classification for Reserved Use

-----Original Message-----From: Wes Cartey <wcartey@aol.com> Sent: Saturday, March 15, 2025 9:19 AM To: Land Management <Imb@matsugov.us> Subject: MSB008189 Land Classification for Reserved Use

[EXTERNAL EMAIL - CAUTION: Do not open unexpected attachments or links.]

To whom it may concern,

We as the property owners at 4231 E Highline Ln fully support the proposal to classify the 12.5 acres at the neighboring property for a new fire and public safety facility.

We look forward to seeing more about this project as it continues forward and are excited to welcome the facility next door.

Respectfully, Wesley & Amber Cartey

By: L. Gray Public Hearing: April 21, 2025 Action: Approved

MATANUSKA-SUSITNA BOROUGH PLANNING COMMISSION RESOLUTION NO. 25-05

A RESOLUTION OF THE MATANUSKA-SUSITNA BOROUGH PLANNING COMMISSION RECOMMENDING APPROVAL OF AN ORDINANCE CLASSIFIYING A PORTION OF LAND LOCATED IN THE CORE AREA KNOWN AS TAX ACCOUNT 18N01E31C013 AS RESERVED USE LAND FOR THE PURPOSE OF AN EMERGENCY SERVICES FACILITY. (MSB008189)

WHEREAS, a twelve and one-half acre portion of tax parcel 18N01E31C013, is proposed for land classification for purpose of reserving land for a future emergency services facility site; and

WHEREAS, the attached Best Interest Finding provides information specific to the parcel to include proposed purpose, and classification, map, site investigation report, interdepartment and public comments; and

WHEREAS, a Borough inter-departmental review was conducted, along with 30-day public notice in accordance with Title 23 and Land and Resource Management Policy and Procedures adopted by the Matanuska-Susitna Borough; and

WHEREAS, through land classification, the parcel identified for specific future purpose which cannot be changed without Assembly approval. NOW, THEREFORE, BE IT RESOLVED, that the Matanuska-Susitna Borough Planning Commission hereby recommends Assembly approval of land classification for a portion of tax parcel 18N01E31C013, as "Reserved Use Lands (ESF)" for purpose of future emergency services facility.

ADOPTED by the Matanuska-Susitna Borough Planning Commission this -- day of --, 2025.

CJ KOAN Ch r


ATTEST

VIERI, Planning Clerk

(SEAL)

YES: Glenn, Koan, McCabe, Fernandez, Collins, Allen

NO: NONE



Central Mat-Su FSA Board of Supervisors Meeting

Station 61 – 101 W. Swanson Ave. Wasilla, AK

Chairman: D. Eller Vice Chairman: J. Steele Board Members: B. Davis L. Szipszky

Aug 12, 2024 – 6 P.M.

REGULAR MEETING MINUTES

I. CALL TO ORDER

The meeting of the Central Mat-Su Fire Service Area Board of Supervisors was called to order at 6:00 p.m. at 101 W. Swanson Ave. Wasilla, AK on Aug 12, 2024.

II. ROLL CALL & DETERMINATION OF QUORUM

Board Members present and establishing a quorum for the Central Mat-Su FSA:

Chairman Dave Eller, Vice Chairman James Steele, Brian Davis, and Luke Szipszky.

Also present were: Michael Keenan, Chief, Central Mat-Su Fire Department (CMSFD) and Shari Lamz, Admin. Assistant, CMSFD

III. PLEDGE OF ALLEGIANCE

Admin Lamz led the "Pledge of Allegiance."

IV. APPROVAL OF AGENDA

Aug 12, 2023

MOTION: Mr. Steele moved, and Mr. Davis seconded, to approve the meeting agenda as presented with one correction.

VOTE: The motion passed unanimously.

V. APPROVAL OF PRECEDING MEETING MINUTES

CENTRAL MAT-SU FSA BOARD OF SUPERVISORS

Regular Board Meeting Minutes

1

- MOTION: Mr. Steele moved, and Mr. Davis seconded, to approve the May 13, 2024 joint board meeting minutes as presented.
- VOTE: The motion passed unanimously.

VI. BOARD REPORTS/CORRESPONDENCE

VII. UNFINISHED BUSINESS

VIII. NEW BUSINESS

Chiefs Report

May 2024 total number of calls – 213

- Structure Fires 4
- Rescue Calls 86
- Medic assists 75
- Extrications 1
- Wildland 5

June 2024 total number of calls - 220

- Structure Fires 4
- Rescue Calls 101
- Medic Assists 73
- Wildland Fires 3 we supported the large wildland fire near between Caswell and Talkeetna. July 2024 total runs 260
- Structure Fires 3 Outstanding building save on a commercial building fire off Hermon.
- Rescue Calls 108
- Medic Assists 79
- Vehicle Fires 5
- Personnel Update
- Firefighter Jason Palenske and FSA Connor Hernandez have been promoted to fill our two FDO
 positions. We are testing now to fill the one vacant Firefighter position with interviews this week.
 Permitting Clerk position is being readvertised. Community Risk Reduction Specialist position is in
 classification now. We are working on re-classifying our open FSA position into a logistics specialist. We
 have hired two part-time building support workers.

Training

- Completed our annual live fire training
- Completed our ISO water supply drills
- Working on target Hazmat training
- Completed NFPA 1403, certified live fire instructor class

Apparatus update

- Rescue 61 is in service at Station 6-1
- Pumper-Tender 62- They found more damage that we will need additional funding. We currently have \$53,999.00 left in the project. The additional repairs are \$86,828.00 over the estimate and they still need to assess the foam and pump systems.

MOTION: Mr. Davis moved, and Mr. Steele seconded, supporting the additional funds needed for repairs on Pumper Tender 62.

٨

١.

CENTRAL MAT-SU FSA BOARD OF SUPERVISORS

VOTE: The motion passed unanimously.

Mr. Steele would like to see the accounting details for the fund balance when we appropriate funds for a project using money from the fund balance.

- Brush 66 In service
- Fire-Vac Inspection Aug 21-22
- Rescue Engines at the port, delivery this week

• Station 62 Annex – Repairs are being made, awaiting roof contractor for final bids Projects

- Station 53 Landscaping and paving completed.
- Station 51- Fill site completed and operational.
- Training complex Paving completed and training pad in use this summer.
- ISO submitting final paperwork this week and they will be here Sept 6.
- State Firefighter Conference Sept 30 Oct 4, Menard Center and HOT classes at Station 62.

Budget – Looking good watching overtime

FY 25 CIP

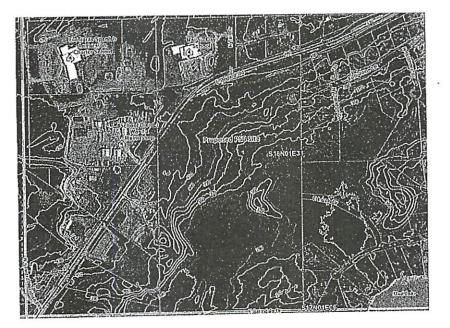
- Fire Prevention Trailer \$375,000.00
- (1) Pumper-Tender \$1,500,000.00 (reduced to 1 truck from 2)
- Station 5-3/6-5 property prep \$3,000,000.00
- Training complex build out \$700,000.00 (\$300,000.00 reduction)
- Turn-Outs \$150,000.00
- Multi-use tractor removed from CIP list.

The Board is seeking clarification on why the tender and tractor were removed from the budget without notice or discussion. Chief Keenan was hoping that someone from DES would be present to address their questions.

New Station Discussion

Location of Land - Distance between the existing stations to the proposed new site

- 6-5 1.5 miles
- 5-2 3.4 miles
- 6-1 4 miles
- 5-1 5.3 Miles



MOTION:

Mr. Steele moved, and Mr. Davis seconded, supporting Chief Keenan to work with land management and DES on moving forward with allocating the land on Bogard and Tait to build the new fire station 5-2/6-5.

VOTE:

The motion passed unanimously.

Budget Process

Mr. Steele would like to get clarification on the board of supervisors role in the budget process. He stated that it is well established in borough code for any board to have a public hearing then the board recommends the annual budget to the manager. The past year or two that has not happened. The board is getting a budget that DES and the manager has already worked on. He questioned "what is our responsibility as a board". He stated the MSB Administration puts out a timeline and nowhere on it does it have a date on when they should receive budget recommendations from boards. Chief Keenan stated he will talk to Director Barkley and Deputy Director Davis about this issue. Mr. Steele suggested that the manager, director, or MSB attorney be at the next meeting to discuss this further.

Mr. Eller stated that he would like to understand the reasoning behind the removal of certain items from the proposed budget without prior knowledge or discussion. Chief Keenan stated that they didn't consult him on how the removal of these things would impact his strategic planning and operations.

5.15.015 DUTIES OF BOARDS OF SUPERVISORS.

- (A) Boards of supervisors for all service areas shall:
- (1) After public hearing, recommend an annual budget to the manager; and

(2) Make recommendations to the manager and the assembly on building programs, equipment acquisition and disposal, administrative policies and procedures, contracts, maintenance needs, and other matters as the manager or the assembly may request

Admin Lamz stated the Clerks Office hasn't received any applications for the vacant board position

CENTRAL MAT-SU FSA BOARD OF SUPERVISORS

Regular Board Meeting Minutes

- IX. OTHER BUSINESS (other items of discussion not listed on agenda)
- X. AUDIENCE PARTICIPATION & BOARD COMMENTS

XI. ADJOURNMENT

Mr. Eller adjourned the board meeting at approximately 7:06 p.m.

DAVE ELLER, Chairman, Central Mat-Su FSA B.O.S.

ATTEST:

Shari Lamz, Admin. Assistant, Central Mat-Su FSA B.O.S.

Minutes approved on:	10/4/24

and the second second states and the second second

of Adapteening Lanes a free date for these of the end of the second second



MATANUSKA-SUSITNA BOROUGH Public Works Department Pre-Design & Engineering Division 350 E. Dahlia Avenue • Palmer, AK 99645 (mailing address) 533 E. Fireweed Avenue • Palmer, AK 99645 (physical address) Phone (907) 861-7723 • Fax (907) 861-7735 E-mail: PD&E@matsugov.us

MEMORANDUM

DATE: May 28, 2024

TO: Jillian Morrissey, Community Development Director

THRU: Lisa Gray, Land Management Division Agent

THRU: Brad Sworts, Pre-Design & Engineering Division Manager

FROM: Mike Campfield, P.E., Environmental Engineer

SUBJECT: Site Investigation for Proposed Public Safety Building – Bogard Road at Tait Drive Intersection

At the request of the Land Management Division, members of the Public Works Department, Pre-Design & Engineering Division, including myself, inspected a Borough-owned property for a proposed future fire station. The new station is intended to serve as a replacement for Public Safety Buildings 6-5 & 5-2. On May 9, 2024, we visited the site on Bogard Road opposite the intersection with Tait Drive, and approximately 3 miles east of downtown Wasilla. The tax parcel identification for the property is T18N, R1E, Section 31, Lot C13.

Prior to visiting the site, we conducted a desktop review of available information such as past-use, road access, soils information, well logs, septic system records, and utility maps. During the site visit we inspected for accessibility, topography, potential flood hazards, existing on and off-site utilities. We used all of this information to consider overall site development feasibility for public safety facilities, specifically fire protection services. The observations are summarized, and recommendations are provided herein.

Observations:

Site: The site is located on Bogard Road and consists of 55.92 acres of mostly undeveloped land with road access from Bogard Road on the north property line, from E. Palmdale Drive on the south property line, as well as from Highline Drive, a cul-de-sac road near the northeast corner of the property. The cul-de-sac is within a 130' x 140' public use easement on the subject parcel. The topography is moderately steep in the north half of the property generally sloping downward from northwest to southeast starting at an elevation of 430 feet down to 344 feet (NAVD 88 datum) in the middle of the property at a grade of roughly 9%. The southern half of the property has steeper slopes and moraine features and contains a 5-acre

depression with a wetland that drains to the southwest. Refer to Photos 1-6, which show the northern half of the property. Other than the depressed area, the site is well drained and outside any flood zones.

Soils on the property are classified by the Natural Resource Conservation Service as Knik silt loam, which consists mostly of course gravels and sands overlain by a layer of silt and organics that is typically 2 feet thick. Vegetation consisted primarily of birch with some spruce and cottonwood trees.

A review of the DEC Contaminated Sites Database shows only one site with a documented history of contamination within a mile of the subject property. It is located approximately ³/₄-mile to the west, at the Alcantra Armory, and the investigation into the contamination has been closed.



Figure 1: Bogard Road Site with Topography

Utilities: Various utilities are available to the site. Along the north side of the property and partially across the property runs a three-phase Matanuska Electric Association (MEA) powerline (Photos 1 and 2). The powerline has sufficient clearance for an access drive to pass below them and any development can connect to this powerline. Matanuska Telephone Association (MTA) has buried copper communication lines in the existing right-of way, on the north side of Bogard Road, opposite the property. Natural gas is also available in the general area to the north of the property.

Drinking water from a relatively shallow groundwater acquirer appears to be available, based on a review of the well log for the School District Maintenance building across Bogard Road. That well was drilled to a depth of 80 feet. This roughly correlates to the open surface water elevation on the south half of the subject parcel.

Recommendations:

The northern half of this property is recommended for development as a public safety building with access onto Bogard Road or to an extension of Tait Drive. A public roadway should eventually be built directly opposite from Tait Drive, so the fire station driveway, if located directly onto Bogard should be spaced sufficiently distant from this future intersection to preserve the safety and mobility of Bogard Road. Proposed site development should not block or preclude site development to the remaining acreage on this parcel to the west, including road connections.

Land should be set aside for future road to provide local connectivity and secondary access. See map below with a conceptual layout of local roads to be developed.



Figure 2: Proposed Future Roads for Local Connectivity on Bogard Road Site




Photo 1 - Powerline crossing Bogard Road looking west




Photo 2 - Powerline on subject property near Bogard Road looking east



Photo 3 – Intersection of Tait Drive with Bogard Road



Photo 4 - Cul-de-sac on Highline Drive looking west onto subject property